CAUTION: TRACINGS ARE NOT TO SCALE, FOR VISUAL APPRECIATION ONLY.

Folio

NM 034/23

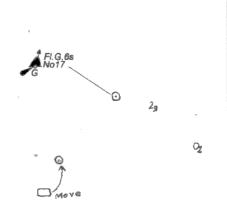
05

PREVIOUS UPDATE 195/21



NC / NE 30 JUN 2018

Chart No. 3017



20°50′

26

087° 00′

Folio

05

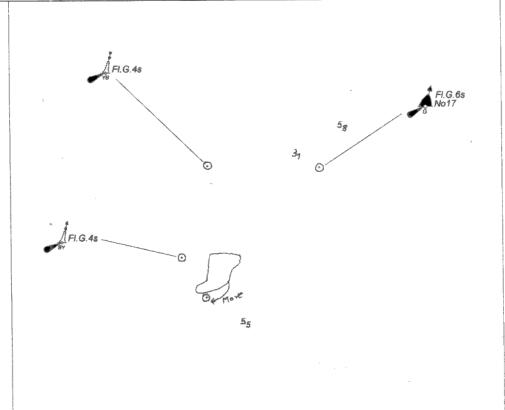
NM 034/23

PREVIOUS UPDATE
NE 15 FEB 2022



NC / NE 15 FEB 2022

Chart No. 3038



20°50′

086° 58′

Folio 05

NM 034/23

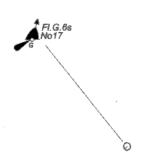
PREVIOUS UPDATE NE 15 FEB 2022



15 FEB 2022

NC / NE Chart No. 3037









20°50′

086° 58′